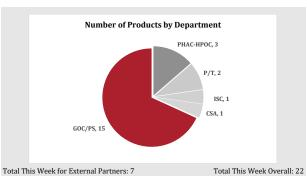


# **GOC Geomatics Products during COVID-19**

The GOC Geomatics section serves a unique function in the Government of Canada, providing emergency management-related geomatics support to the Government Operations Centre, and other departments. Many departments do not have dedicated geomatics staff, and while events are occurring, their resources are drawn to other activities. Since the full-scale response effort began for COVID-19, GOC Geomatics has been assisting others with their work, in addition to the regular GOC-related taskings and responsibilities. The numbers shown here represent the activities since March 20, 2020.

## Previous Week - May 31 to June 06



## **GOC/PS Products**

MB Wildfire maps

DOB - Wildfire Map

NWT Flooding maps

#### ISC Products

Risk Status of First Nation Communities

# P/T Products

NWT PS RO Flooding Maps

# PHAC - HPOC Products

FN Population Maps

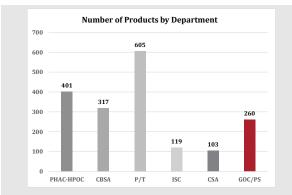
## CSA Products

Order extension for flood monitoring NWT

## Highlights

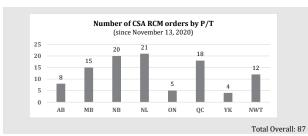
- · Extended RCM imagery capture plan in the Mackenzie Delta Region for Aklavik, NWT
- · Completed the Wildfire Story maps
- · GOC Geo Hub has been accepted to ESRI Living Atlas
- · Completed colour-coded CAHS symbol sets
- · Meeting with Transport Canada's Dangerous Goods Geo group
- · Final preparations to migrate from NRCan Azure to PS Google Cloud
- · Added Wildfires webmaps to GOC Geo Hub

# Total products to date



## Total for External Partners: 1545

Total Overall: 1805



#### **GOC/PS Products**

DOB - Flood Map (on-going)

DOB - Wildfire Map (on-going)

# DFAA (on-going)

MB Fires (concluded)

Soyuz Rocket Launch Map (concluded)

Prince Albert Fire, SK (concluded) Federal Holdings Map (concluded)

Coin Design (concluded)

Soyuz2 Rocket Launch Map (concluded)

VV18 Launch Map (concluded)

Northern ON Flood Map (concluded)

Virtual GOC Tour for CIOC (concluded)

Spring Flooding Placemat (concluded) Soyuz OneWeb Rocket Launch (concluded)

GOC Planning Map (concluded)

ON COP (concluded)

Common Operating Picture (concluded)

#### PHAC-HPOC Products

#### FN Population Maps (on-going)

COVID Border Crossing Analysis (concluded)

Daily vessel tracking (concluded)

World / Canada COVID Total Counts (concluded)

POE with PHAC Presence (concluded)

Federal Quarantine Lodging Maps (concluded)

# CBSA Products

US Hot Spots File Hosting (concluded)

CBSA POE Testing Maps (concluded)

### P/T Products

# NWT PS RO Flooding Maps (on-going)

R2 + RCM Imagery Transfers (concluded)

# ISC Products

Risk Status of First Nation Communities (on-going)

# CSA Products

# RCM Orders for P/T's (on-going)

RCM Standard Coverage Shapefiles (concluded)